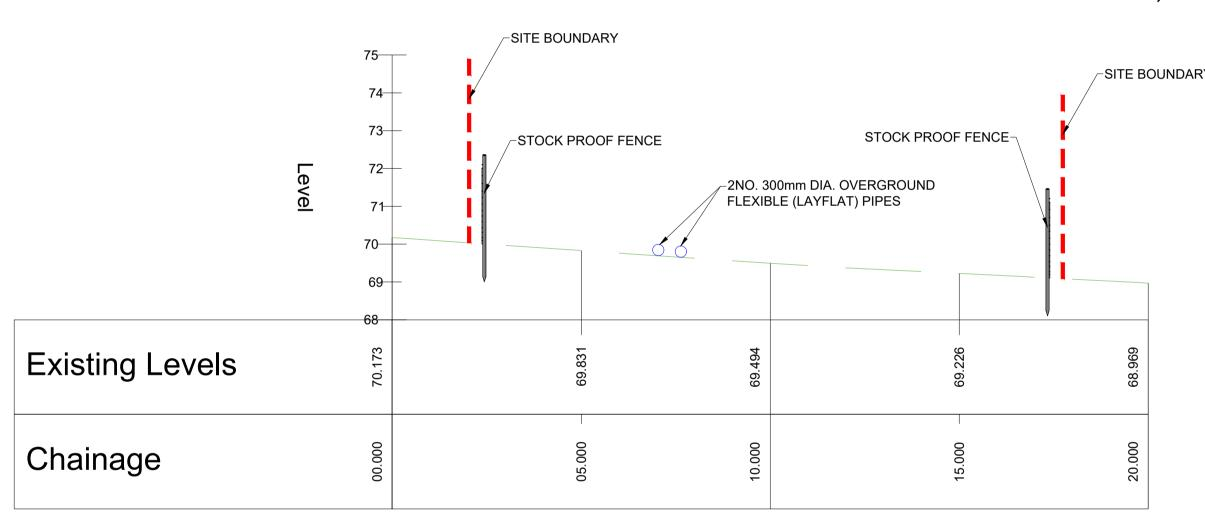
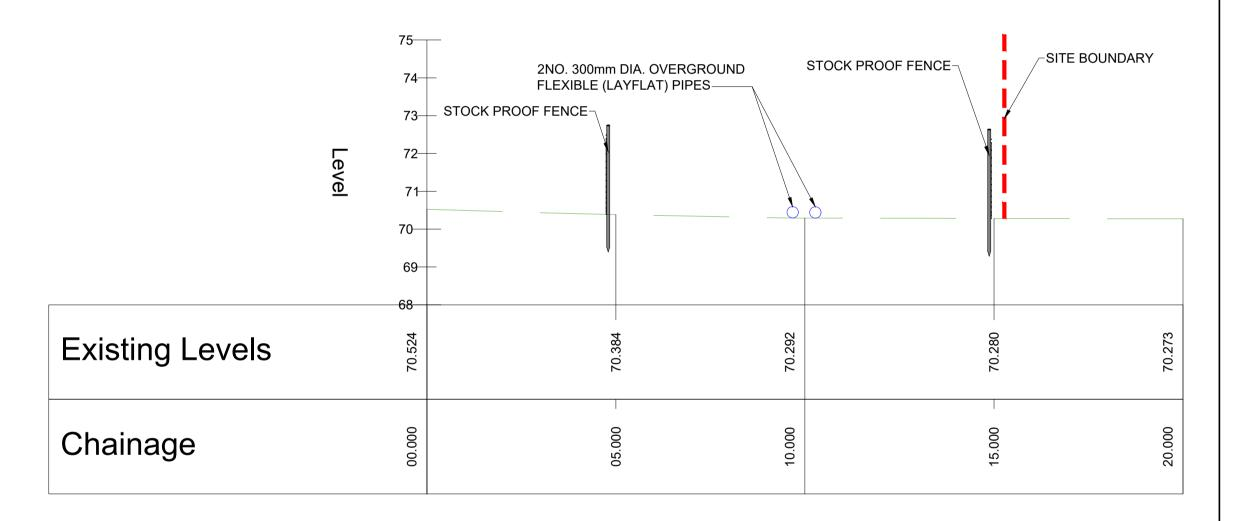


SECTION A - TYPICAL INTAKE COMPOUND CROSS SECTION

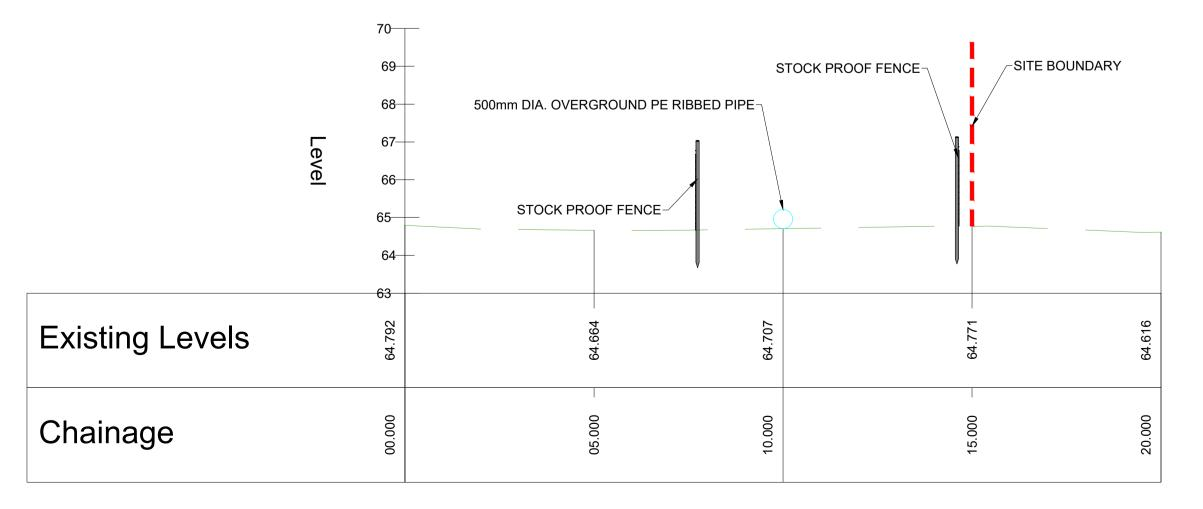
CH0.0M TO 45.0M SCALE H 1:100 , V 1:100





SECTION B-TYPICAL SECTION THROUGH PIPELINES WITH FLEXIBLE (LAYFLAT) PIPE

CH0.0M TO 20.0M SCALE H 1:100 , V 1:100 SECTION C CH0.0M TO 20.0M SCALE H 1:100 , V 1:100



SECTION D-TYPICAL SECTION THROUGH PIPELINE WITH 500MM DIA. HDPE RIGID PIPE

CH0.0M TO 20.0M SCALE H 1:100 , V 1:100
 P01
 12.09.2024
 ISSUED FOR PLANNING
 CP
 IB

 REV
 DATE
 DESCRIPTION
 BY
 APP

 PROJECT:

 LOUGH FUNSHINAGH INTERIM FLOOD

DO NOT SCALE FROM THIS DRAWING. USE FIGURED DIMENSIONS IN ALL CASES. VERIFY DIMENSIONS ON

SITE AND REPORT ANY DISCREPANCIES TO THE

DESIGNERS IMMEDIATELY. THIS DRAWING TO BE READ

IN CONJUNCTION WITH THE DESIGNERS © THIS

DRAWING IS COPYRIGHT AND MAY ONLY BE

REPRODUCED WITH THE DESIGNERS PERMISSION

ALL DRAWINGS ARE TO BE READ IN CONJUNCTION WITH ALL

ARCHITECTURAL, SERVICES AND ENGINEERING DRAWINGS.

REFERENCE SYSTEM: IRISH TRANSVERSE MERCATOR (ITM)

3. ANY DISCREPANCIES BETWEEN THESE DOCUMENTS SHALL BE

. AERIAL IMAGERY, WHEN USED, IS SOURCED FROM MICROSOFT BING MAPS THROUGH THE OPEN LICENSING AGREEMENT WITH

3. ALL DIMENSIONS ARE IN MILLIMETRES, UNLESS NOTED

BROUGHT TO THE ATTENTION OF THE ENGINEER.

RELEVANT SPECIFICATIONS, BILLS OF QUANTITIES,

. ALL LEVELS ARE IN METRES RELATED TO; DATUM: ORDNANCE DATUM MALIN HEAD

4. DRAWINGS ARE NOT TO BE SCALED.

GEOID: OSGM15

OTHERWISE.

RELIEF SCHEME

INTAKE COMPOUND AND PIPELINE CROSS SECTIONS

T:

Comhairie Contae
Ros Coméin
Roscommon
County Council



DRAWN:	CHECKED:	APPROVED:
C.P.	M.F.	I.B.
PROJECT NUMBER:	DATE:	SCALE @ A1:
24821	SEPT 2024	1:100
STATUS DESCRIPTION		STATUS:
EOD DI ANNUNO		0.4

DRAWING NUMBER: REV: 24821 - MWP - 00 - 00 - DR-C-1002 P0